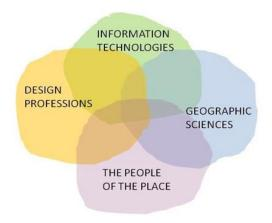


Annual Report 2019



Implementing the SDGs Using GIS and GeoDesign Technologies

Our Core Values

We believe that the world is one and its challenges are one. That humanity is one, created equal, with equal rights to all resources and opportunities, which must be made available to everyone.

Using enterprise Geographic Information Systems (GIS), GeoDesign and related technologies we will design a visual solution to eradicate physical, emotional and mental poverty on our planet and thus fundamentally change the way humanity lives in and creates its environment.



We believe that when organizations operate as a team with a shared vision, shared goals and shared sacrifices, success is assured. Respect and regard for each other internally must be a reflection of the work we attempt to do externally. Building on SDG #17 (Means of Implementation), we strive to establish global partnerships for comprehensive and holistic planning and accountability for development.



We continue to build a working environment that is fun, creative, challenging and where there is a desire to learn and to question and disagree without fear of reprisals.



We are committed to making these values become a reality and failure is not an option.

Mission

Visualize, analyze, explain, and disseminate data to make sustainable development plans universally accessible.



Vision

Fundamentally change the way humanity lives and creates its environment.



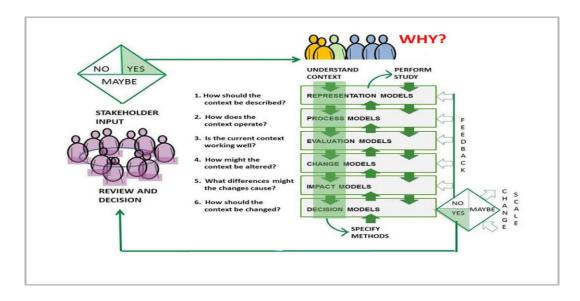
Goal

Build a visual framework to implement the Sustainable Development Goals.

Table of Contents

1.	Core Values2
2.	Mission, Vision and Goal3
3.	Participatory GeoDesign Workflow/Stakeholder Engagement 5
4.	Executive Message 6
5.	Accomplishments 6
6.	Pilot in Manyatta, Kisumu, Kenya 7
7.	Emphasis for Coming Year8
8.	Board of Directors, Staff9
9.	Financial Information
10.	Call to Action/Donate11

Participatory GeoDesign Workflow



Stakeholder Framework In Manyatta



Executive Message

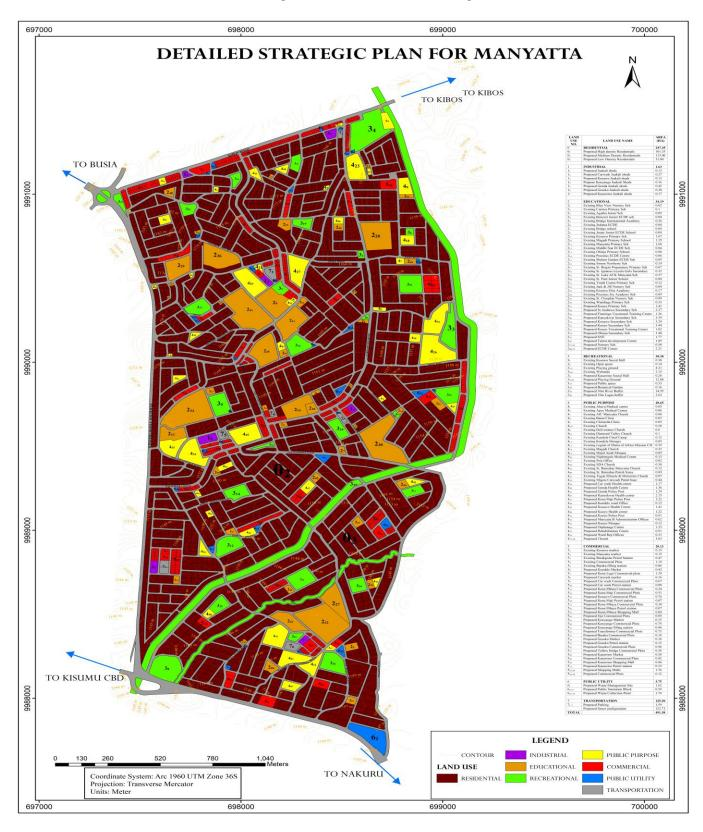
The Focus of 2019:

- To complete a pilot to show how GIS and GeoDesign and related technologies can be used to accelerate the implementation of the 2030 Agenda through integrated, comprehensive and holistic planning for development.
- To assist Bluefield's Bay in completing their development plan for the community to the best we can.

Accomplishments

- Etta was invited and delivered a keynote presentation to the Regional Center for Mapping Resources for Development (RCMRD) in Nairobi, Kenya in August 12-15 to show the power of GeoDesign in achieving the 2030 Agenda for Sustainable Development.
- 2. We continue to be proud of our accomplishment of having completed a proof of concept and now a pilot, and in the developing world. In that regard, ICGC together with Antioch University completed a pilot in the informal settlement of Manyatta in the Port City of Kisumu, Kenya.
- 3. The following Board Members left the Board of Directors: Ms. Jessica Lowing and Mrs. Grace Rahme.
- Mrs. Carol Padmore-Martindale will return and Dr. Demetrios Argyriades and Mrs. Filloreta Gashi joined the Board.
- 5. ICGC's web address: www.icgc.ngo; Contact email: info@icgc.ngo

Pilot in Manyatta, Kisumu Kenya



Emphasis for Coming Year 2020

- A goal for 2020 is to do a side event at the United Nations sponsored by the Missions of Jamaica and Kenya to show how the pilot was conducted and to recommend that it is adopted by the UN for use as a model to accelerate the implementation of the 2030 Agenda.
- 2. To stress to the Member States and the Deputy Secretary General's Office that significant progress toward the implementation of the 2030 Agenda can be made by adapting the middle step of suggesting to each country, especially the LDCs and Developing Countries that integrated comprehensive planning of each country can be a significant milestone toward 2030. This could be done through the United Nations Development Programme (UNDP).
- Communicate to UN and Member States that in the next 5-6 years all
 developing countries can potentially complete an integrated comprehensive plan
 virtually in the cloud of each country.

Board of Directors Board of Directors

Ms. Etta D. Jackson, Chair
Dr. Jeanne-Marie COL, Vice-Chair
Mr. Abderrahmane Hassani Alaoui, Treasurer
Carol Padmore-Martindale, ESQ
Mrs. Nafy NGOM, Board Member
Dr. Demetrios Argyriades
Mrs. Filloreta Gashi

Staff

Ms. Etta D. Jackson, Chief Executive Officer

Mr. Kenneth Lohr, Project Manager and GIS Administrator

Greg Lemaire, GeoDesign Associate

Milind Joshi, Web Master

Internal Consultants

Dr. Robert Mpoyo- Africa Liaison

Mrs. Mirriam Omala-Gauvin- African Union Liaison

Financial Information

Beginning Assets for Year 2019 = \$2,391.68

Revenue

Board Dues- \$2863.20

Microsoft Refund- \$4.90

Donations- \$2107.90

Total Revenue for 2019 = \$7367.68

Expenses

\$2309.91-Amazon Web Service Cloud Computing

\$39.12-HP Insta Ink

\$42.00-MTA Travel Expenses

\$2900.00- ESRI software licenses renewal

\$60.00-NYCON Membership

\$793.00- D&O Insurance for March 23, 2019-March 23, 2020.

\$1.95- Fee for insurance payment

\$ 49.99- Domain name renewal with Dynadot

\$49.00- FundsforNGOs

\$65.00- Zoom renewal

\$54.00- Payment to TD Credit Card for Microsoft Office Software

\$34.95-Yahoo Domain-

\$268- Payment to the United Nations for the use of electronic equipment used in Side Event between the Mission of Jamaica and ICGC May 10th, 2016. (\$260 for payment and \$8.00 for cashier's check to the United Nations.)

\$99.06- Payment for Dinner Meeting of Etta and Jeanne with GeoDesign Team

49.99- Dynadot domain name re-registration

Total Expenses \$6815.97

End of Year Balance for Year 2019 = 551.71

Call to Action

- We are already four years into the 2030 Agenda and with ten years left and with not much time for all 193 countries of the United Nations to achieve their goal of implementing the Agenda.
- Work with RCMRD to adopt the pilot to serve the twenty countries of Eastern and Southern Africa.
- Work with UNDP to use the pilot as a model for the implementation of the 2030 Agenda globally.
- Donate: Please help us continue this vital work of eradicating extreme poverty
 through development planning that 'Puts Equality on the Map'! Make a donation
 at: https://www.kindest.com/donate/the-institute-for-conscious-global-change

Thank you for your continued support!